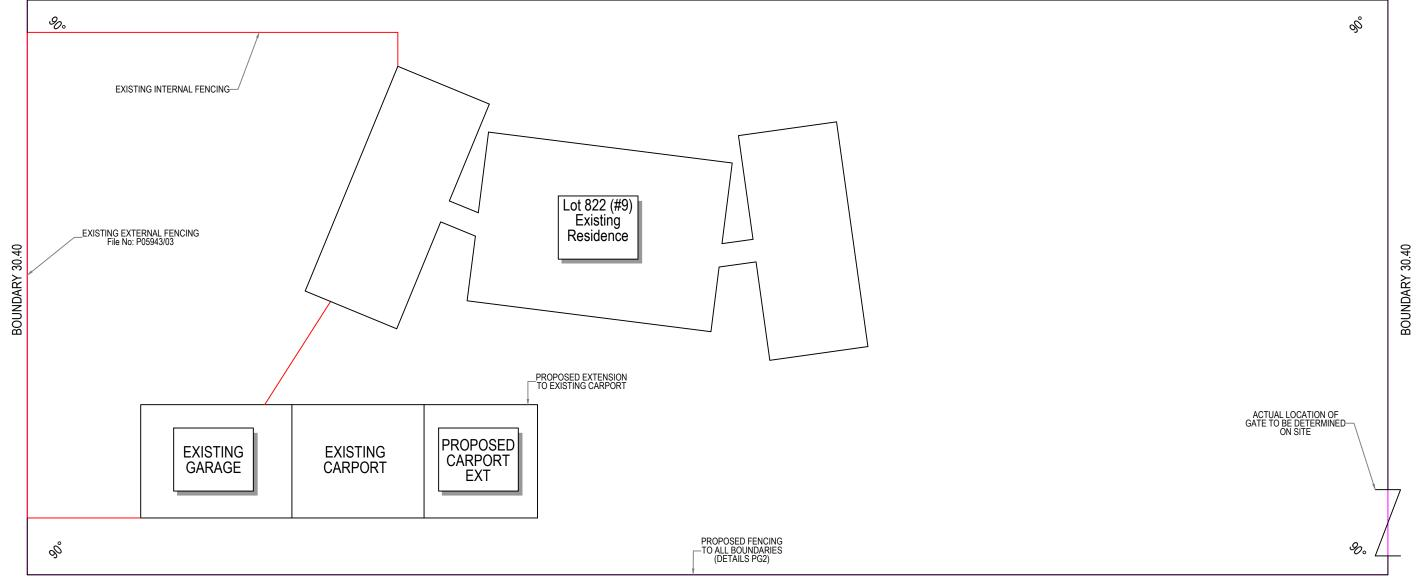
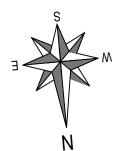
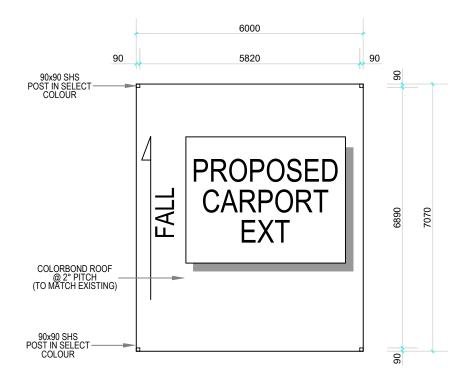
BOUNDARY 72.00



BOUNDARY 72.00



CLIENT:	D &	JLAMONT	STAGE:	Working Drawings	DATE:	06/02/2022	SHEET No.	$\neg \neg$		
REV:	DATE:	DESCRIPTION:	DWG:	Site Plan	SCALE	1:200	_			
			ADDRESS:	Lot 822 (#9) Kingsbury Drive Jarrahdale, 6124			1	OF 2		
ALL DRAWING, PLANS AND DESIGNS ARE SUBJECT TO COPYRIGHT AND ANY ATTEMPT OR ACTUAL INFRINGEMENT BY USING, REPRODUCING OR COPY THE SAME WHOLLY OR IN PART WITHOUT WRITTEN PERMISSION FROM THE DESIGNER WILL RESULT IN LEGAL PROCEEDINGS.										
Ordinary Council Meeting - 17 July 2023										

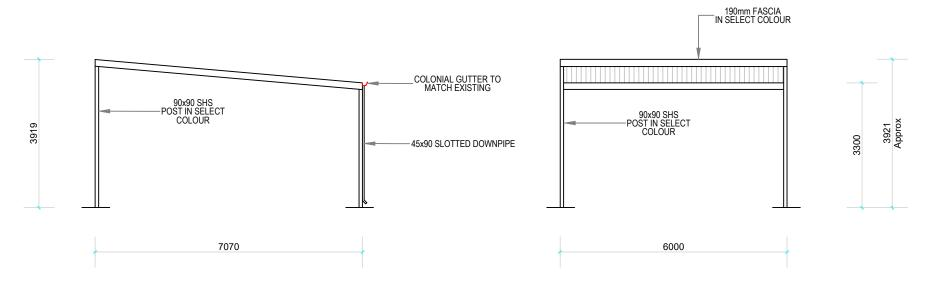






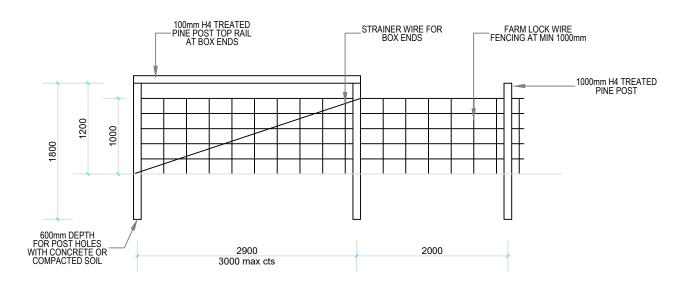
CARPORT PLAN

SCALE: 1:100



E1 - FRONT ELEVATION SCALE: 1:100

E2 - LEFT ELEVATION
SCALE: 1:100



TYPICAL FENCE DETAIL SCALE: 1:50

CLIENT: D & J LAMONT			STAGE:	WORKING DRAWINGS	DATE:	06/02/2023	SHEET No.
REV.	DATE	DESCRIPTION	DWG:	SECTIONS AND DETAILS	SCALE:	NOTED	
			ADDRESS:	Lot 822 (#9) Kingsbury Drive Jarrahdale, 6124			2 OF 2
	ALL DF	RAWING, PLANS AND DESIGNS ARE SUBJECT TO COPYRIGHT A	ND ANY ATTEMPT OR ACTUAL INFRINGEMENT BY USING, F	REPRODUCING OR COPY THE SAME WHOLLY OR IN PART WITHOUT WRITTEN	PERMISSION FROM THE D	ESIGNER WILL RESULT IN LEGA	L PROCEEDINGS.