

Review of Boundary Road MoU – Rowley Road - PCF Presentation – 5 September 2022

Shire of Serpentine Jarrahdale City of Armadale



MoU revisions

24 April 1990				
Road	Location	Responsible LG		
Rowley Road	Taylor Rd to Nicholson Rd	City of Armadale		
Rowley Road	Nicholson Rd to Hopkinson Rd	Shire of SJ		
Rowley Road	Hopkinson Rd to Hilbert Rd	City of Armadale		
Rowley Road	Hilbert Rd to Phar Lap Dr	City of Armadale		
Hopkinson Rd	Rowley Rd to Tip entrance	City of Armadale		
Keenan St	Eleventh Rd to end	City of Armadale		
Eleventh Rd	Railway line to South West Hwy	City of Armadale		
North Rd	Admiral Rd to end	Shire of SJ		

01 November 1998				
Road	Location	Responsible LG		
Rowley Road	Wolfe Rd to Nicholson Rd	City of Armadale		
Rowley Road	Nicholson Rd to Hopkinson Rd	Shire of SJ		
Rowley Road	Hilbert Rd to Phar Lap Dr	City of Armadale		
Hopkinson Rd	Rowley Rd to Rowley Rd	Shire of SJ		
Hopkinson Rd	Rowley Rd to Tip entrance	City of Armadale		
Hilbert Road	Rowley Rd to Rowley Rd	City of Armadale		
Keenan St	Turn circle to Eleventh Rd	City of Armadale		
Eleventh Rd	Keenan St to South West Hwy	City of Armadale		
North Rd	Full Length Shire of S			

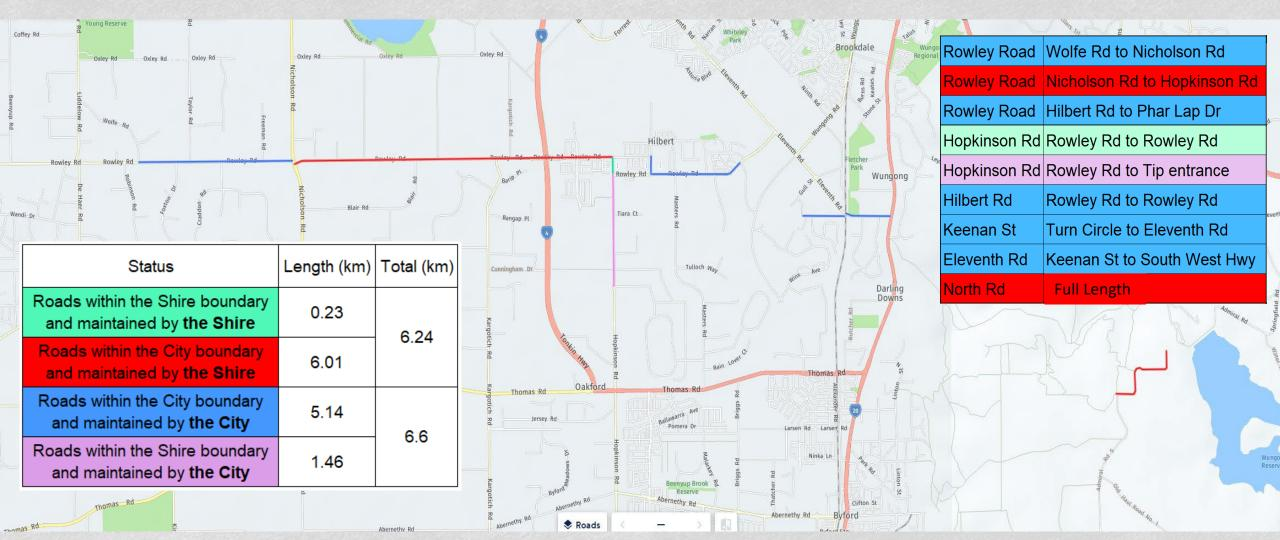
01 March 1999				
Road	Location	Responsible LG		
Rowley Road	Wolfe Rd to Nicholson Rd	City of Armadale		
Rowley Road	Nicholson Rd to Hopkinson Rd	Shire of SJ		
Rowley Road	Hilbert Rd to Phar Lap Dr City of Armadale			
Hopkinson Rd	Rowley Rd to Rowley Rd	Shire of SJ		
Hopkinson Rd	Rowley Rd to Tip entrance	City of Armadale		
Hopkinson Rd	Tip entrance to boundary	Shire of SJ		
Hilbert Road	Rowley Rd West to Rowley Rd East	City of Armadale		
Keenan St	Turn circle to Eleventh Rd	City of Armadale		
Eleventh Rd	Keenan St to South West Hwy	City of Armadale		
North Rd	Admiral Rd to third 90degree bend Shire of SJ			

01 February 2001				
Road	Location	Responsible LG		
Rowley Road	Wolfe Rd to Nicholson Rd		City of Armadale	
Rowley Road	Nicholson Rd to Hopkinson Rd		Shire of SJ	
Rowley Road	Hilbert Rd to Phar Lap Dr		City of Armadale	
Hopkinson Rd	Rowley Rd to Rowley Rd	Shire of SJ		
Hopkinson Rd	Rowley Rd to Tip entrance		City of Armadale	
Hilbert Road	Rowley Rd to Rowley Rd		City of Armadale	
Keenan St	Turn circle to Eleventh Rd		City of Armadale	
Eleventh Rd	Keenan St to South West Hwy		City of Armadale	
North Rd	Full Length	Ordinary Counci	Shire of SI I Meeting - 12 December 2022	

Maintenance agreement 01 February 2001

Road	Location	Length (km)	Responsible LG	Verge Res	sponsibility
Rowley Rd	Wolfe Rd to Nicholson Rd	2.25	City of Armadale	South side SJ	North side CoA
Rowley Rd	Nicholson Rd to Hopkinson Rd	4.71	Shire of SJ	South side SJ	North side CoA
Rowley Rd	Hilbert Rd to Phar Lap Dr	1.36	City of Armadale	South side SJ	North side CoA
Hopkinson Rd	Rowley Rd to Rowley Rd	0.23	Shire of SJ	East side SJ	West side CoA
Hopkinson Rd	Rowley Rd to Tip entrance	1.43	City of Armadale	East side SJ	West side CoA
Hilbert Rd	Rowley Rd to Rowley Rd	0.23	City of Armadale	South/West side SJ	North/East side CoA
Keenan St	Turn circle to Eleventh Rd	0.62	City of Armadale	City of A	Armadale
Eleventh Rd	Keenan St to South West Hwy	0.68	City of Armadale	City of A	Armadale
North Rd	Full Length	1.3	Shire of SJ	Shire	e of SJ

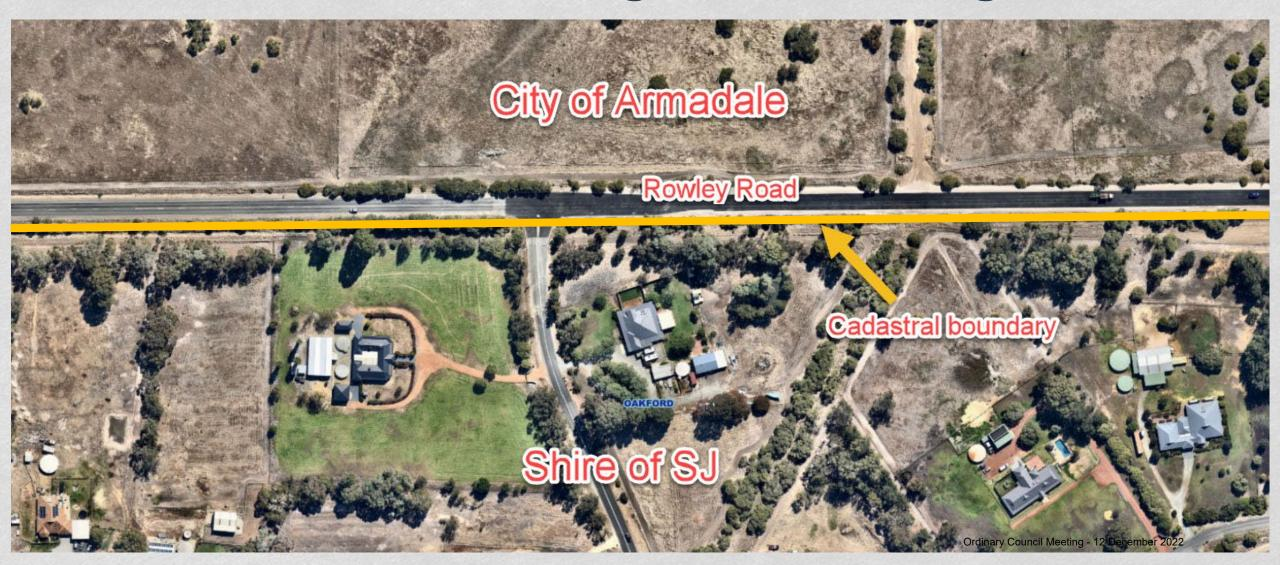
Road maintenance responsibility based on 2001 M0U



Local government boundaries at Hopkinson Road



Example of boundary line between the City of Armadale and the Shire of SJ based on the Landgate aerial image



Liability transfer by terminating the MoU

The Shire to the City

Rowley Rd

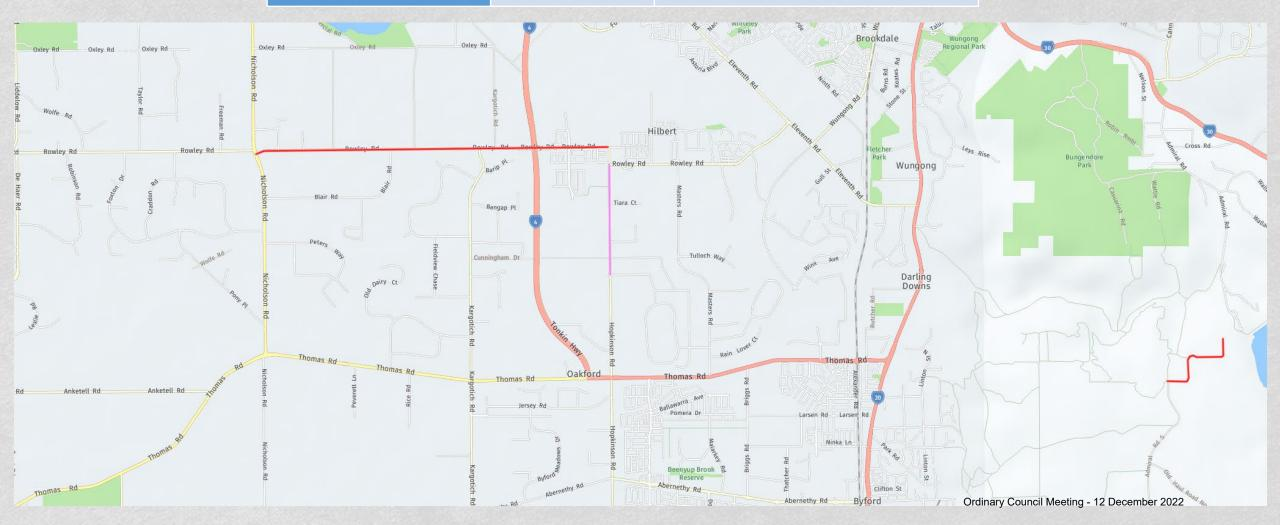
Nicholson Rd to Hopkinson Rd

Full Length

The City to the Shire

Hopkinson Rd

Rowley Rd to Tip entrance



Financial implications

Transfer of asset liability from the Shire to the City by terminating the MoU

Road Name	Length (Km)	Approximate Asset Replacement Cost (2017/18 Infrastructure Valuation)	Approximate annual Maintenance cost
Rowley Road	4.71	\$4,200,000	\$150,000
North Road	1.3	\$350,000	\$6,000

Transfer of the liability from the City to the Shire by terminating the MoU

Road Name	Length (Km)	Approximate Asset Replacement Cost (2017/18 Infrastructure Valuation)	Approximate annual Maintenance cost
Hopkinson Road	1.46	\$1,300,000	\$30,000



Thank you

Visit us

♠ 6 Paterson StreetMundijong WA 6123

Contact us

95261111

@ info@sjshire.wa.gov.au

Connect with us

sjshire.wa.gov.au

f facebook.com/shireofsj

twitter.com/shireofsj

instagram.com/shireofsj

